

WELLER CARTOGRAPHIC SERVICES LTD.

Is pleased to continue its efforts to provide map information on the internet for free but we are asking you for your support if you have the financial means to do so?

If enough users can help us, we can update our existing material and create new maps.

We have joined PayPal to provide the means for you to make a donation for these maps. We are asking for \$5.00 per map used but would be happy with any support.

Weller Cartographic is adding this page to all our map products. If you want this file without this request please return to our catalogue and use the html page to purchase the file for the amount requested.

click here to return to the html page

If you want a file that is print enabled return to the html page and purchase the file for the amount requested.

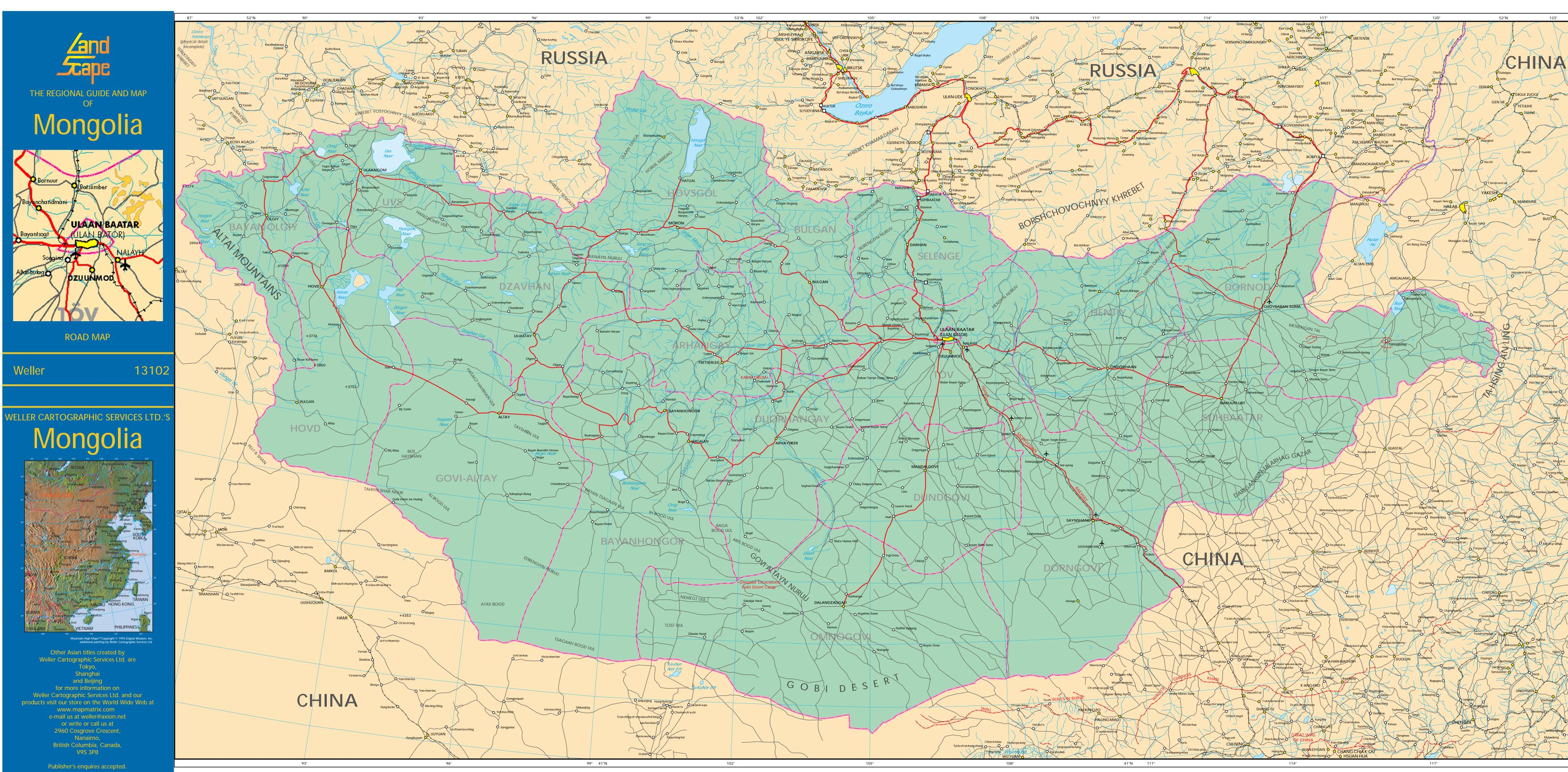
click here to return to the html page

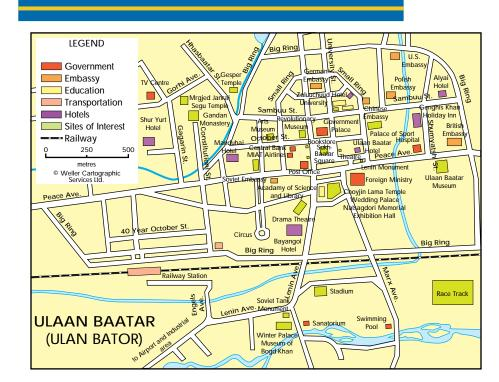
We can sell you Adobe Illustrator files as well, on a map by map basis please contact us for details.

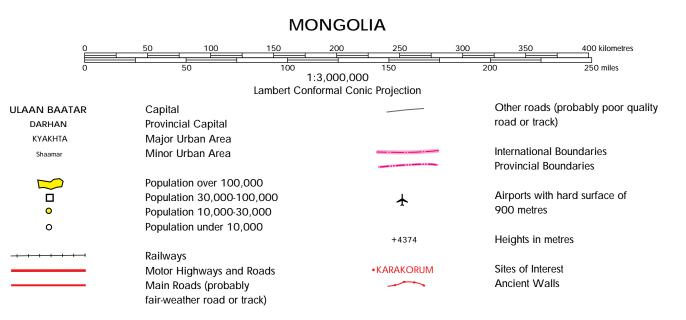
click here to reach weller@axion.net

If enough interest is generated by this request perhaps, I can get these maps back into print as many users have asked.

Thank you for your support, Angus







GEOGRAPHY AND HISTORY The geographic area called Mongolia is comprised of an area of high steppe and desert sandwiched between China in the south and Russia in the north. The region is completely landlocked. Generally, it is a plateau between 900 and 1,500 metres high. However, in the west are the Altai Mountains. The highest peak in the country of Mongolia is Tayan Bood Uul at 4.374 metres. Since the plateau is high, landlocked and northerly, it results in a climate that is dry and cold. The average rainfall is below 38 cm per year (52 cm is considered adequate for farming without irrigation). Thus, successful agriculture can only be carried out with irrigation in those places where steady sources of water can be counted upon. The usual crops in these irrigated areas are wheat and oats. Temperature extremes also occur within the Gobi Desert, with summer for loyalty, men were given the opportunity to rise through the ranks and take daytime temperatures around 40°C and near 0°C at night. Winter temperatures

Due to the harsh environment, most of Mongolia is grassland. Forests cover about 10% of the land area and are primarily composed of larch. These forests are mostly in the northern portion of the country. Historically, the people have had to adapt to a pastoral nomadic existence. The nature of their goods and livelihood were based on animal products—wool, hides, meat, cloth and leather. The people did not manufacture any products that required significant infrastructure or lengthy production. As nomadic people, they had to have personal goods that were highly portable and necessarily utilitarian. An environment devoid of trees for fuel makes manufacturing difficult and the existing fuel, dried animal dung, is hardly the fuel of heavy industry. Prehistorically, Mongolia seems to have had human occupation as far back as 200,000 BC. As time and archaeological work progress, the prehistory of Mongolia will be filled in, but for now, we have to rely on the records of the Chinese who fought with tribes here during the 4th or 5th century BC. The Mongol history was written by their foes until the time of Genghis (Jenghis) Khan and always seems to describe the people as a warrior race against whom great

walls were built and fierce battles fought. One should remember that these are not wars of nations, but rather plundering raids by a variety of tribes who fought with one another as much as with the Chinese. The Chinese themselves were not a unified nation but rather a group of kingdoms. By 1000 AD, this area of the world with was beginning to form nations from the tribes and small kingdoms that had existed before. All that was needed for significant social upheaval was a leader with a vision and strength of arms to carry out the vision out. Temujin, later called Genghis (Jenghis) Khan. Who as a boy saw his father killed by a rival tribal group. Upon, escaping he began a long campaign of revenge. It is implied that from time to time Temujin was thwarted or abandoned by allies and positions of power and authority based on their military skill. Temujin was proclaimed Genghis (Jenghis) Khan in 1206, at the Mongolian capital Karakorum. Europe has a parallel leader to Genghis (Jenghis) Khan, Charles the Great

(Charlemagne 771 to 814). Although his Frankish Empire did not compare in size to Genghis Khan's, its policies of literacy, administration, commerce and cultural exchange mean as much to the West as the Mongol leader's did to the East. In the past, as it is today, knowledge, information, intelligence or espionage—call it what you will—and an educated elite are the keys to defeating your enemies. Thus, these two men set up the infrastructure for two of the world's great civilizations. Having united the Mongolian tribes, Genghis Khan began campaigns to expand his territory. The Mongols created an empire that held sway over all of central Asia, northern Europe, northern India, China and border areas like northern Vietnam and Japan. The sons, grandsons and heirs to his skills as an 1370, when they were driven out of Beijing. They finally were completely crushed in 1388, when they were driven out of Karakorum and defeated on the

Mongolia no longer plays a major role in world affairs but individual tribes have harassed the Chinese society right up to this century. After the Russian revolution, that the part of Mongolia officially called the Mongolian People's Republic broke away from China and allied itself with Russia. During the next 70 years Mongolia followed the Russian form of communism. Those knowledgeable of Soviet history will have no trouble in following the modern history of Mongolia. The names are different but the policies are similar. The capital of Mongolia is Ulaan Baatar and has a population of about 600,000. The city is on the banks of the Tuul River at an elevation of 1,350 metres and at the foot of the Bogdo Ula which rises about 900 metres over the city. The city was founded in 1649 as a religious centre and later prospered due to the tea route between China and Russia. Ulaan Baatar is the centre of all team located and named *Protoceratops and rewsi*, *Ovirapator philoceratops* and the important facets of a modern nation. As an economic centre, it produces the traditional products of a pastoral agricultural society mentioned earlier. Its cultural significance is defined by the university, library and religious structures. It is the country's transportation hub thanks to the presence of the Trans-Mongolian Railway connecting with Russia and China. The Mongolian nation is at a modern crossroads. Its former relationship with Russia has collapsed due to recent events. Trade has to be paid for with hard cash rather than barter and has resulted in trade dropping by over 60%. There

are indications that the society is trying to achieve ethnic purity. Their two greatest protagonists, the Russians and the Chinese, have been harassed. Russians have been beaten up on the streets and the Chinese were largely are hundreds of miles apart. The Flaming Cliffs is one of the areas in the east country. Regard these so-called roads with extreme caution. Washboards, expelled in the 1960's. The small Chinese population that remains, keeps a low profile while being quite successful as businessmen in the new economy. As a traveler, heading into what appears to be a state in transition be aware of Kheerman Tsav. Without a doubt more sites will be discovered here and to the the ancient oriental curse—"May you live in interesting times." Be careful south in northern China. administrator and military tactician ruled all or part of his territory until about traveling in the Far East, particularly in those nations that have been dominated There are many books about hunting dinosaurs in Mongolia a recent good be single party politics. These states often have had political police and are read is *Dinosaurs of the Flaming Cliffs* by Michael Novacek, 1996. A.W. suspicious of foreigners. There are people who thoroughly enjoy Mongolia, because of the numerous challenges of traveling in a country so early in its

tourism industry. Others may find the adventure more arduous. Inform yourself TRAVEL INSIDE MONGOLIA before you travel here, get all the books you can and be prepare. BEST OF LUCK. A.W.

HUNTING DINOSAURS Thousands, perhaps millions of children are captivated by the knowledge that 65 million years ago and beyond strange creatures roamed a very much different world. Windows to that world are few and far between but one of the best is found in southern Mongolia. The window to the past was opened by the expeditions of Roy Chapman mammal bones ever to be found at that time. Politics and eventually war, including The Cold War ,saw an end to most North and 70's by the Polish, the 1980's by the Canadians and now in the 1990's by the Americans again. All these expeditions were supported by the Mongolian government of the day and it scientists. know the area as the Flaming Cliffs. There are many sites in this region and they undeveloped nations. Mongolia remains a remote and largely inaccessible and is called Bayn Dzak. Other sites going westward are Tegrugeen Shireh, Khoobor, Tatal Gol, Ukhaa Tolgod, Khulsan, Ultan Ula, Bugin Tsav and

Unfortunately, writing about travel within an third world country is problematic. I suggest that tourists use the internet the local library and professional travel agencies to advise them of local conditions. A.W. WARNING REGARDING ROADS

Mongolia is a huge country, 1,560,000 sq. km. in area and paved roads are

The lines purporting to show land communication routes within Mongolia MUST be regarded as unverified data. The map appears to indicate that Mongolia has Andrews in 1922,1923 and 1925 ending in 1928. During these years his a highly-developed road network. In reality, almost all the 'roads' shown are information that will make this a much better map in its following editions. rutted tracks across the grassland, suitable for the occasional truck or 4x4 that Corrections and suggested improvements can be sent to the cartographer, the recently popular Velocirapator other fantastic finds were some of the oldest dares to attempt to traverse the undulating prairie. Most of the lines that are Angus Weller at weller@axionet.com or a net search for Angus R. Weller, parallel to other lines are 'new' tracks replacing 'old' tracks. Unfortunately, we have no way of knowing which are which; both show equally on aerial American expeditions to the fossil beds bed of Mongolia. However, other mapping. Without driving each track, it is impossible to determine its current expeditions were undertaken during the 1940's by the Soviet Union, the 1960' status. Furthermore, as each track becomes more intensely used, it deteriorates through non-existent maintenance and spawns a parallel track. As Mongolia develops, a formal road network will come into existence. The only paved roads outside the urban areas are a 60 km stretch south of Ulaan The area of significant interest is in southern Mongolia. Most North Americans Baator and the road north to Naushki on the Russian border. As one of the truly collapsed bridges, severe potholes, mud baths, and unmarked dips and fords

DISCLAIMER This map of Mongolia was an experiment in mapping a country using Adobe Illustrator. Researching this map has presented many challenges. Weller cartographic Services has been unable to determine a definite spelling for place names, so would appreciate assistance from travellers and scholars in replacing

errors with more commonly accepted spellings. Similarly, road/track information is unreliable. Existing reference maps are contradictory and incomplete. Does Hasagt (near Altay) really exist without some sort of track to it.? If so, where? Do the roads/tracks shown on this map really end where our available research information indicate? Logic says no, but where do they go? More importantly, do they exist? Are they usable? We are Please regard this map as a provisional map. It is better than anything else that

is available, but we are very conscious of the weaknesses inherent in this map and respectfully request your patience and co-operation in providing details of mapmatrix.com or the address in the copyright notice.

©Weller Cartographic Services Ltd. 2960 Cosgrove Crescent, Nanaimo, British Columbia, Canada, V9S 3P8

Although every effort has been made to ensure that the information contained in this map is up to date and accurate, the author and publisher can accept no liability for the consequence of any mistake or error in content or representation. We would gratefully receive information concerning errors or omissions. Please contact the

publisher with changes.